Joint Meeting 2019 A Year in Review

Sharing Our Progress on Greenways and Trails

Topics

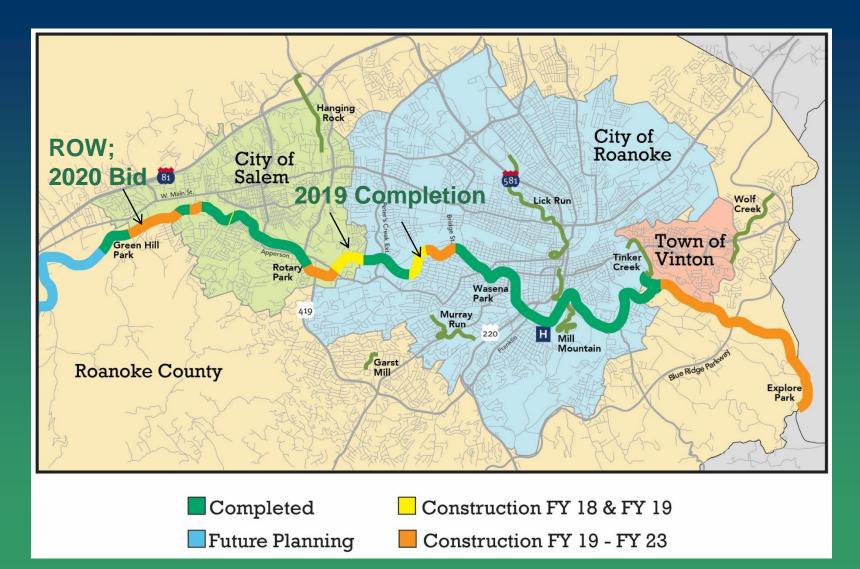
- Roanoke River Greenway
- Hinchee Trail
- Locality Projects
- Other Initiatives
- Next Year

From Last Year: What Will We See in 2019?

- Roanoke River Ribbon Cutting at Aerial Way
- ✓ Garden City Ribbon Cutting
- Hinchee Trail Ribbon Cutting
- ✓ Construction of East Main St.
- Construction of Cook Drive section


Roanoke River Greenway - #1 Priority

2018 Greenway Plan Map with 2019 Updates




Roanoke River Greenway – Cook Drive





Roanoke River Greenway – Aerial Way to NS Yard



Roanoke River Greenway

West

- Acquired 4 of 5 ROW parcels (GH to Mill)
- Re-work of environmental
- Financing negotiations with VDOT

Barnhardt Creek

- Engineering sent to VDOT for review
- JPA submitted

Roanoke River Greenway - Bridge the Gap

- Walker Foundry sued the City
- Walker Foundry for sale



The property listing includes this site plan, which includes an extended Roanoke River Greenway, canoe landing, as a restaurant.

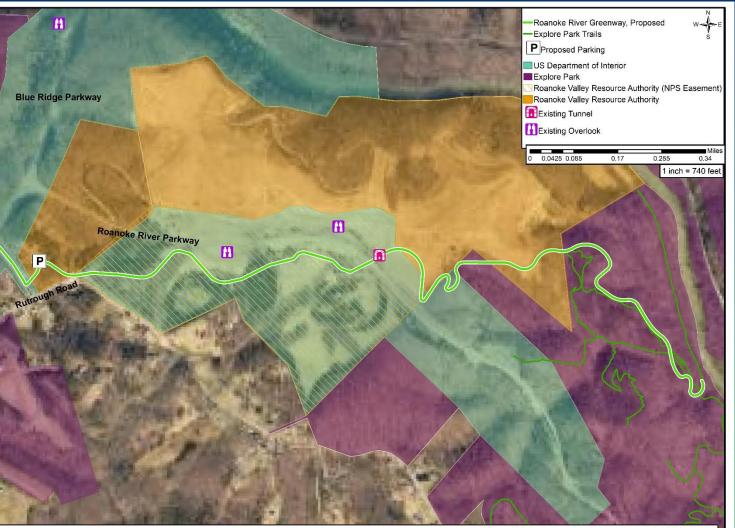
Roanoke River Greenway - East

- WVWA to BRP: ROW and environmental
- Holland Heirs Property may be available
- County application for additional funding under BRP
- City application for funding for bypass of Underhill



Roanoke River Greenway - East

 90% plans to Explore Park; environmental almost done






UPC 113356 East Roanoke River Greenway: Blue Ridge Parkway Crossing on Highland Road Date: 9/3/2019



Hinchee Trail

- Transfer 235 acres from Pathfinders and Hinchee Pace LLC to Roanoke County.
- Obtain ROW on the road from adjacent landowners who have a partial interest in it.
 Install gates, signs, parking lot.
 Grand opening.

Hinchee Trail



Hinchee Trail







Locality Projects – Town of Vinton

- 20th Anniversary of Wolf Creek Greenway
- Bench in Honor or Lynn and Peggy Bryant





Town of Vinton – Glade Creek Greenway













Locality Projects – Town of Vinton

- E-Scooter/Dockless mobility device ordinance and policy to be adopted by December 17, 2019.
- STBG grant applications: Gus Nicks Boulevard Pedestrian/Bicycle Crossing and Glade Creek Greenway Phase 3 Engineering Study.
- Town Website Redesign, Launch Aug. 29





Garden City Greenway







• Murray Run Greenway Repair (Hurricane damage 2018)





• Murray Run Greenway Bridge Deck Replacement - AECOM





- Morningside Trail
- Read Mountain Greenway
- Mill Mountain Trail Plan Update





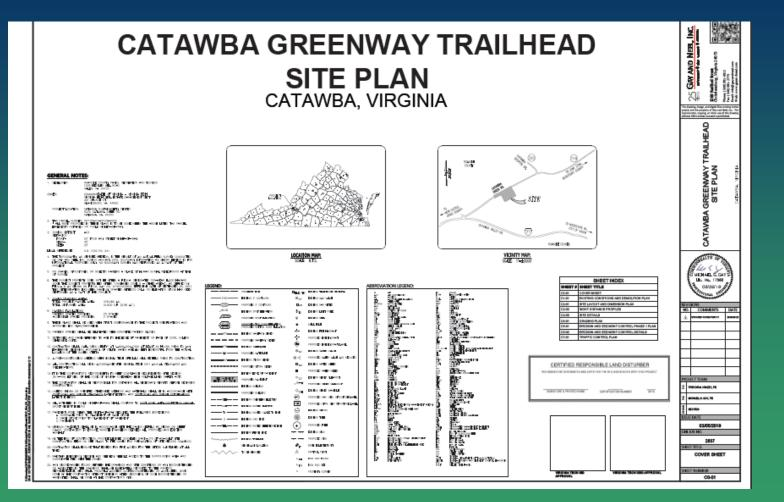
City of Roanoke - Trails at Carvins Cove





Catawba Greenway





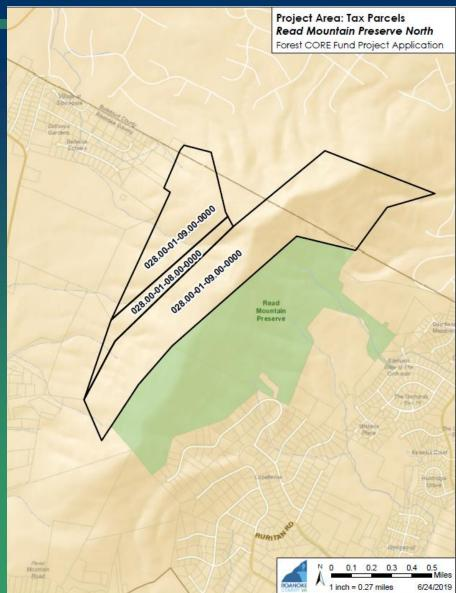
Explore Park







Received VOF grant of \$600,000 for Read Mountain



Locality Projects – City of Salem





Locality Projects – Botetourt County

Recreation Incentive Fund projects

- Informational kiosk and highway signage at intersection of Blue Ridge Turnpike and US Forest Service 634. Sponsored by the Back Country Horsemen.
- Website blog posts with maps for selected national forest trails used for mountain biking, Buchanan-Arcadia area. Sponsored by Muddy Squirrel.
- Signage every 2-3 miles along the 45 mile stretch of the James River in Botetourt. Sponsored by James River Association and Twin River Outfitters.

Planning for the Future

- Roanoke City Comprehensive Plan
- Roanoke City Parks Master Plan
- Rural Bikeway Plan
- Hollins Area Plan
- Oak Grove Area Plan
- 419 Plan



MASTER PLAN 2019-2028



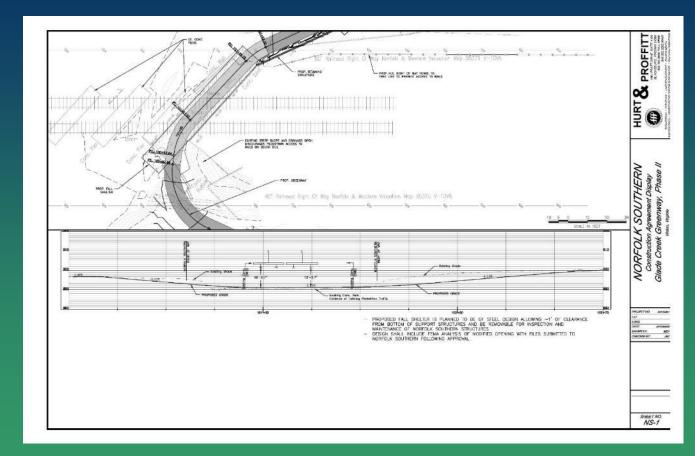






Planning for the Future - Engineering

- Catawba Trailhead
- Glade Creek Phase 2b
- Tinker Creek Greenway



Coordinating with Others in Region and State

- Valley to Valley Trail
- AT Triple Crown
- LAP Conferences
- Virginia Trails

SUCR Virginia Department of Conservation and Recreation	
Home 🚽 Map Species/Communities Search	Terms & Conditions About Us Contact Us Help
😥 Switch Basemap 😡 Add Resources	0 📐 🔎 🚔 🎘 🖬 🕢 🐼 🕤 Find address or place 🔍
Layers Make a Map Feature Search Managed Conservation Lands Managed Conservation Lands	◆ OHIO ● Ph
ConserveVirginia	N RARVIANC Balance
Conservation Planning Potential Rare Species Richness Ecological Cores Natural Land Network Forest Conservation Values	Washington, D.C. Heteroforty - Stauton VIRGINIA
Watershed Model Generation Access Model Cultural Resource Preservation Index Agricultural Model Development Vulnerability Model	WEST VIR CINIA Blaktburg Roanske
Reference Layers	Norfolk
24K Grid National Wetlands Inventory Scenic Rivers Streams (NHD)	report Print Winston-Salem O Bullion Salem Paday Mount (



Coordinating with Others Locally

- Clean Valley Day
- Niagara Relicensing








Celebrating (Enabling) Other Outdoor Initiatives

IRONMAN

- Swimming at Carvins Cove – 1.2 mi.
- Biking from there to Rivers Edge 56 mi.
- Running on Roanoke River Grnwy – 13.1 mi.







Carilion Clinic IRONMAN 70.3 Virginia's Blue Ridge Triathlon

Roanoke, Virginia - Sunday, June 7, 2020

The Carilion Clinic IRONMAN® 70.3® Virginia's Blue Ridge triathlon will be held on

Staffing Changes



What Will We Do in 2020?


- Roanoke River West Construction
- Barnhardt Creek Bridge Construction
- Glade Creek Phase 2A Construction
- Boulevard Construction
- New Website
- Read Mountain Acquisition



What Might We Do in 2020?

- Roanoke River City Right-of-way? Walker?
- Holland Heirs Purchase?
- Fairland Lake Acquisition?





Thank You to All Our Partners

Thank you to all who work so tirelessly on greenways and trails.



